

Depository Library Conference

October 15, 2001

U.S. Department of the Interior U.S. Geological Survey

Additional Web Sites

- www.usgs.gov/education
- biology.usgs.gov/features/kidscorner/kids crnr.html
- www.usgs.gov/earthscience
- earthquake.usgs.gov
- Volcanoes.usgs.gov





Biological Resources

- Web site: http://biology.usgs.gov
- Programs Support the sound management and conservation of our Nation's biological resources.
- Publications Status and Trends of the Nation's Biological Resources, Biological Science Reports and Information Technology Reports


≥USGS

Geology

- Web Site: http://geology.usgs.gov
- Science Programs:
 - Geologic Hazards, Landscapes and Coasts, and Earth Resources
- Publications: Formal and Informal Series
 - Fact Sheets, Professional Papers, General Interest
 Publications, Digital Data Series, Thematic Maps, Open
 File Reports, New Publications Of the USGS
- National Geologic Map Database







Water Resources

- Web Site: http://water.usgs.gov
- Water Programs: State, Regional and National – Quantity, Quality, Ground
- Water Data: On-line Streamflow, Water Quality, Water Use, Flood Tracking
- Publications: Water Supply Papers, Fact Sheets, Posters, TWRI, WRIR





National Mapping

- Web site http://mapping.usgs.gov
- Programs:
 - Cooperative Topographic Mapping
 - Land Remote Sensing
 - Landscape Analysis



Geographic Information



Topographic Maps



Ortho Imager



Raster Graphics



Vectors



Elevation



Satellite Imagery



Land Cover Characterizatio



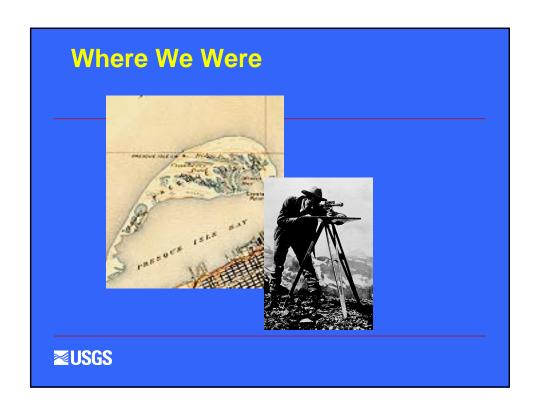
Aerial Photography

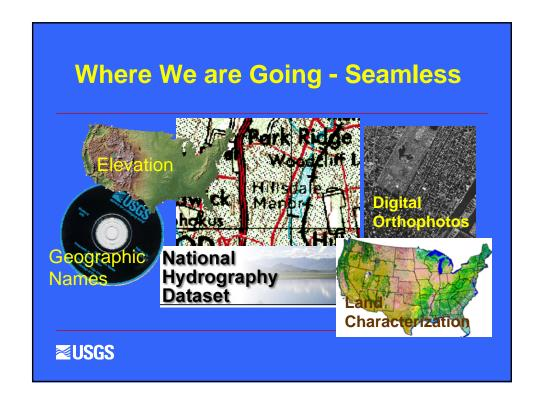


The National Map

- Over the next 10 yrs we, together with our partners, will implement a revision strategy that provides information to our customers where currentness is measured in weeks, rather than years or decades.
- http://nationalmap.usgs.gov





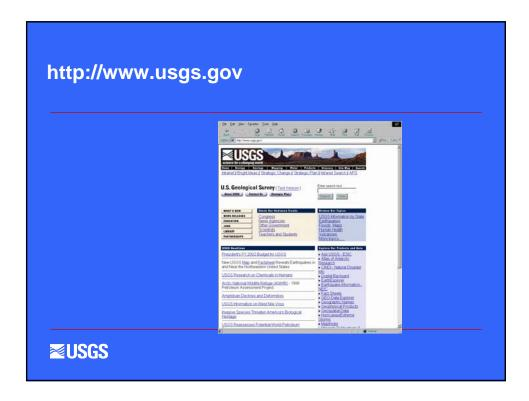


Information Access

- Web URL: http://www.usgs.gov
- Information Services 1-888-ASK-USGS
- USGS Library http://library.usgs.gov



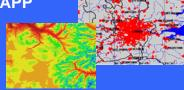
⊠USGS



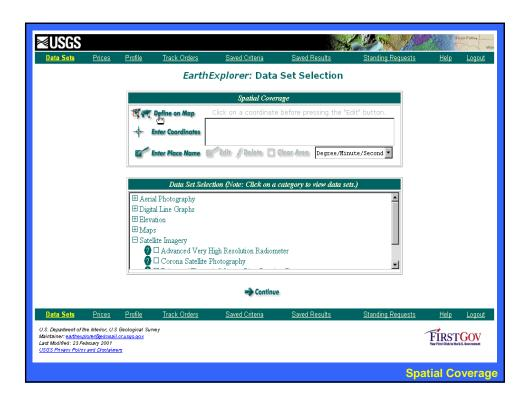



Earth Explorer

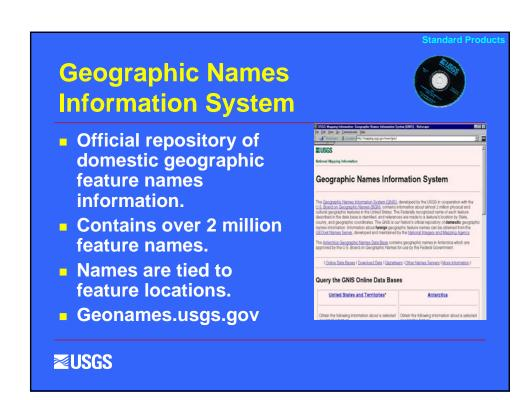
- Earthexplorer@usgs.gov
 - Over 60 Datasets Represented
 - Landsat, AVHRR, DLG's, DEM's, DRG's, DOQ's,
 - Paper Maps: topo quads, Forest Service Visitor Maps
 - Aerial Photography: NAPP




≥USGS







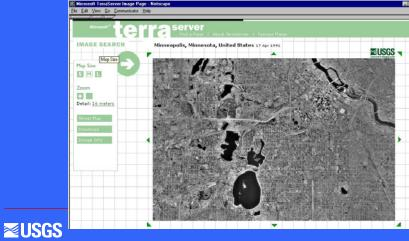


New York, NY Landsat 7 Image



⊠USGS





Rea Mueller U.S. Geological Survey 517 National Center Reston VA 20192

Phone: 703-648-5954 FAX: 703-648-5939

E-mail: rlmueller@usgs.gov

⊠USGS