U. S. DEPARTMENT OF THE INTERIOR BUREAU OF LAND MANAGEMENT GENERAL LAND OFFICE RECORDS

Federal Land Patents
Survey Plats and Field Notes
Land Status Records

Presented by Frances A. Hager, Librarian Arkansas Tech University Russellville, Arkansas



GENERAL INFORMATION

The Bureau of Land Management provides live access to Federal land conveyance records for the Public Land States, including image access to more than five million Federal land title records issued between 1820 and the present. There are also images related to survey plats and field notes, dating back to 1810.

GENERAL INFORMATION (CONT.)

Due to the organization of documents in the General Land Office collection, this site **DOES NOT** currently contain every Federal title record issued for the Public Land States.

LAND PATENTS

- Federal Land Patents offer researchers a source of information on the initial transfer of land titles from the Federal government to individuals.
- * This allows the researcher to see
 - + Who-Patentee, Assignee, Warrantee, etc
 - + Location—Legal Land Description
 - + When-Issue Date
 - + Type of patent

LAND PATENTS, CONT.

- * Types of Patents
 - + Cash entries
 - + Homestead
 - + Military Warrants
- × Displays
 - + Basic information in table format
 - + PDF of actual document



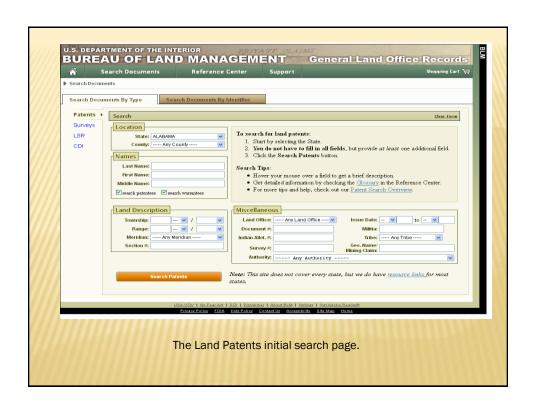
SEARCHING LAND PATENTS

- **×** Location
 - + State
 - + County
- * Name
 - + Last Name
 - + First Name
 - + Middle Name


SEARCHING LAND PATENTS, CONT.

- Land Description
 - + Township
 - + Range
 - + Meridian
 - + Section
- Miscellaneous
 - + Land Office
 - + Document #
 - + Indian Allot. #
 - + Survey#
 - + Issue Date

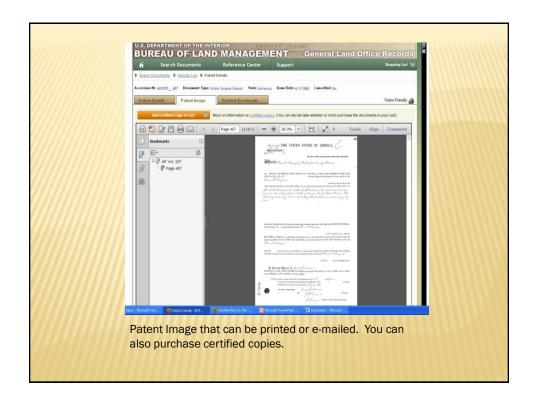


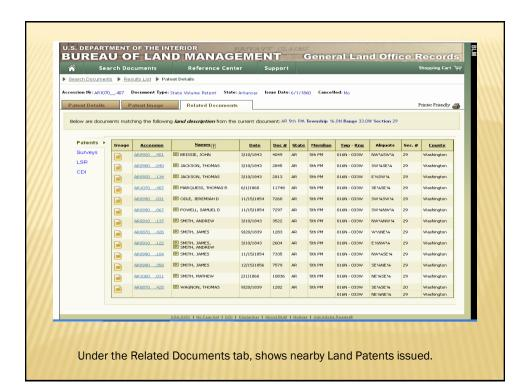


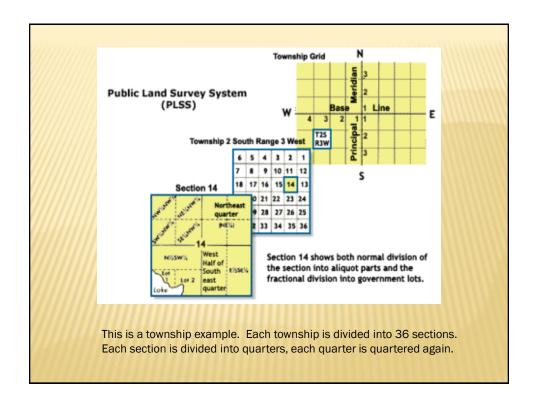












SURVEY PLATS AND FIELD NOTES

Survey Plats are part of the official record of the cadastral survey. Surveying is the art and science of measuring the land to locate the limits of an owner's interest thereon.

A cadastral survey is a survey that creates, marks, defines, retraces or re-establishes the boundaries and subdivisions of Federal Lands of the United States.

SURVEY PLATS AND FIELD NOTES, CONT.

The survey plat is the graphic drawing of the boundaries involved with a particular survey project, and contains the official acreage to be used in the legal description.

SURVEY PLATS AND FIELD NOTES, CONT.

Field notes are the narrative record of the cadastral survey. They are written in tabular format and contain the detailed descriptions of the entire survey process including the instrumentation and procedures utilized, calling all physical evidence evaluated in the survey process, and listing all of the individuals who participated in the work.

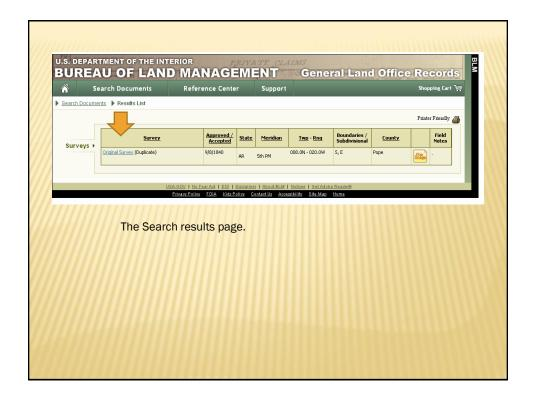
SEARCHING SURVEY PLATS BY TYPE

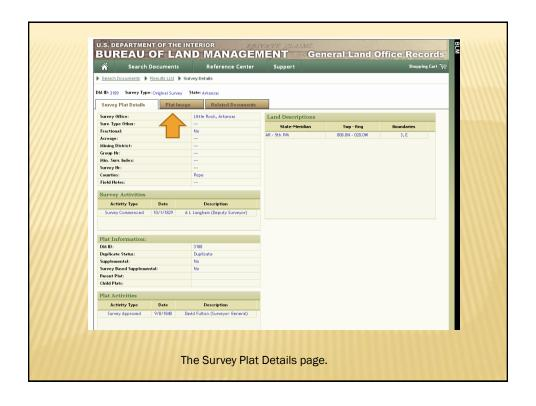
- * Location
 - + State
 - + County
- Land Description
 - + Township
 - + Range
 - + Meridian

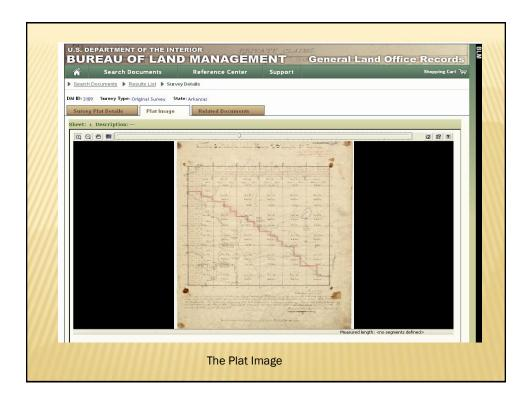
SEARCHING SURVEY PLATS BY TYPE (CONT.)

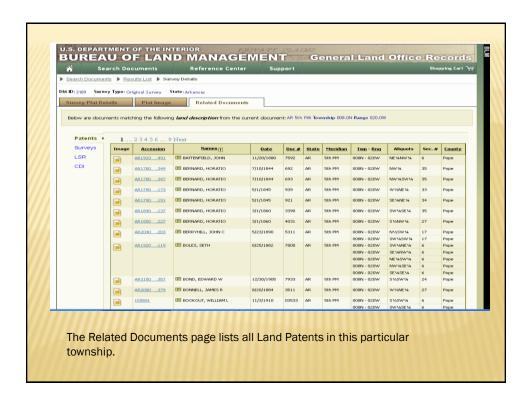
- * Miscellaneous
 - + Survey Type
 - + Surveyor
 - + Contract/Group Number
 - + Approved Date
 - + Survey Number











LAND STATUS RECORDS

Land Status Records are used by the Bureau of Land Management Western State Offices to document the ongoing state of a township's Federal and private land regarding title, lease, rights and usage. These documents include Master Title Plats, which are a composite of all Federal surveys for a township.

LAND STATUS RECORDS (CONT.)

Other Land Status Records include Use Plats, Historical Indices, and Supplemental plats.

SEARCHING LAND STATUS RECORDS

- * Location
 - + State
 - + County
- Land Description
 - + Township
 - + Range
 - + Meridian
- × Document Type

SEARCHING LAND STATUS RECORDS (CONT.)

Only the western states of Arizona, Colorado, Idaho, Kansas, Montana, North Dakota, New Mexico, Oklahoma and South Dakota are available for searching.

You can contact me with questions or for more information at:

fhager@atu.edu

